

The Landing Phase II

TBD Varney Lane, Pasco/Franklin County MLS #278361, 278362, 278363, 278364, 278365, 278366

Contact

Kirt Shaffer | 509.521.9183 kirt@tippettcompany.com



SUMMARY

Available fall of 2025.

This office/retail strip center located in Pasco, WA at the entrance to the new Tri-Cities Airport Business Center. This prime location on the corner of the lighted intersection of Varney Lane and Argent Road.

The Tri-Cities Airport Business Center is an 86-acres business park strategically located near the entrances of both the Tri-Cities Airport and Columbia Basin Community College. Easy access to both freeways (I-182 and US-395).

The Business Center is designed for commercial office buildings, retail and hospitality. The Business Center is supported by 7,000 Columbia Basin College students, a growing residential population and existing businesses including Washington's 3rd largest airport (Tri-Cities Airport) serving over 800,000 passengers annually.

LEASE PRICE \$29.00/RSF + NNN

Suite 100 — 1,904.11 RSF Suite 101 — 1,337.93 RSF Suite 102 — 1,409.94 RSF Suite 103 — 1,409.94 RSF Suite 104 — 1,479.80 RSF Suite 105 — 1,763.90 RSF

ADDRESS

TBD Varney Lane, Ste 100 - 105, Pasco, WA 99301

TAX PARCELS

117-010-010 and 119-180-011

CONTACT

Kirt Shaffer
Office 509.545.3355
Mobile 509.521.9183
kirt@tippettcompany.com
2815 St, Andrews Loop, Suite F
Pasco, WA 99301



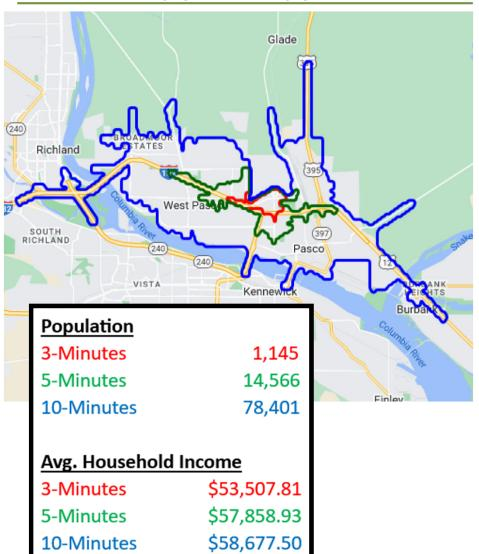
TRI-CITIES AIRPORT BUSINESS CENTER



https://www.portofpasco.org/uploads/properties/PoP AirportMarketing Brochure Digital.pdf



AREA DEMOGRAPHICS



TRAFFIC COUNTS

10,000 Trips per day on Argent

(Est. by PBS Engineering based on recent traffic study)

UTILITIES

Power - Franklin PUD

Water & Sewer – City of Pasco

LINKS

Municipal

https://www.pasco-wa.gov/

https://www.franklincountywa.gov/

Economic Development

https://www.portofpasco.org/

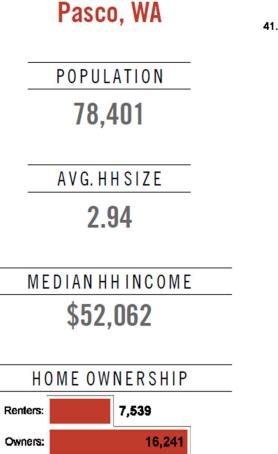
https://www.tridec.org/

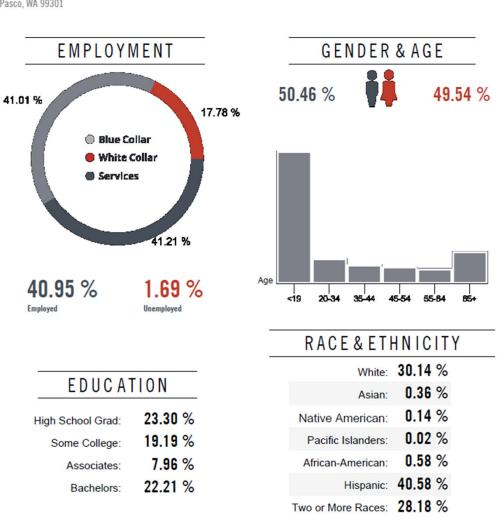


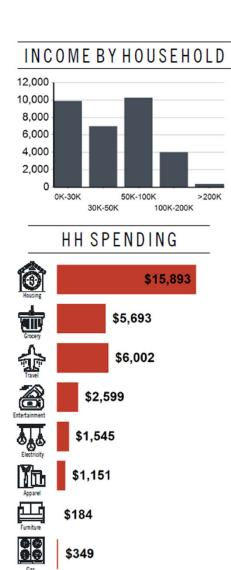
CITY DEMOGRAPHICS

Demographics are determined by a 10 minute drive from 0 Varney Lane, Pasco, WA 99301

CITY, STATE

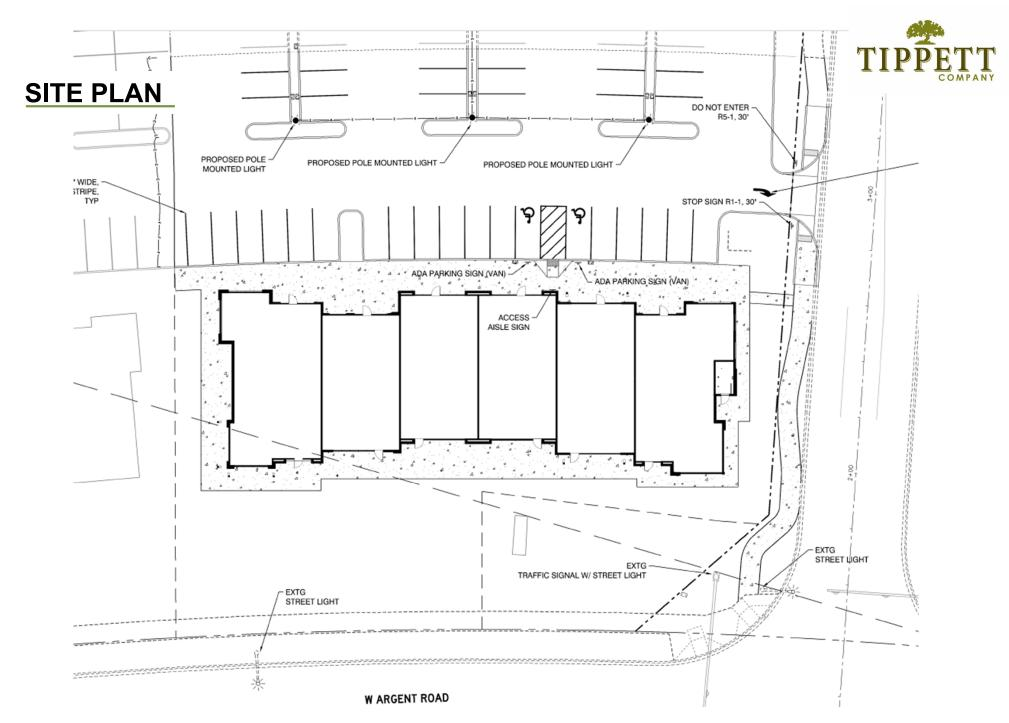






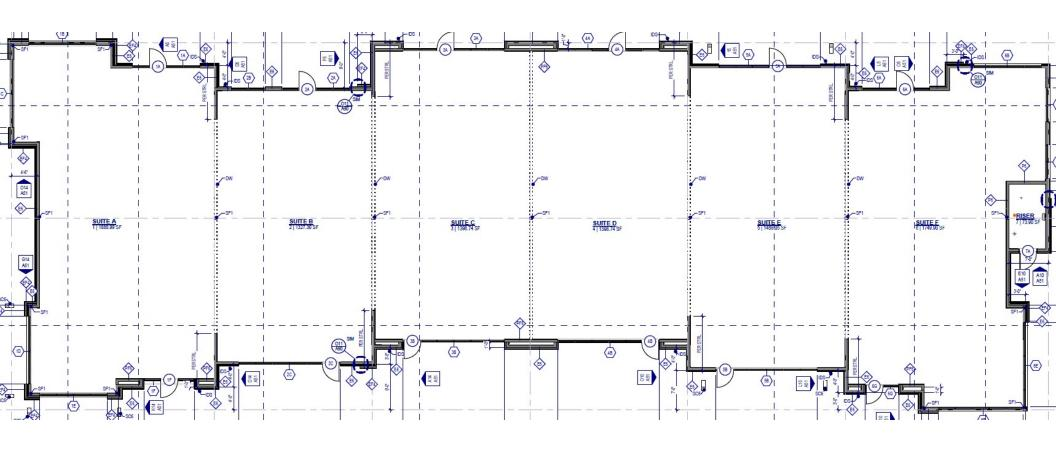








FLOOR PLAN





SCHEMATIC DRAWINGS

