

## **Commercial Lot Ready for Development** 8516 W Gage Blvd, Kennewick, WA 99336-8120 MLS 268821

Contact

Kirt Shaffer | 509.521.9183 kirt@tippettcompany.com



#### **SUMMARY**

Commercial lot ready for development located in the Tri-Cities Central Business & Retail District.

Nearby business types include Costco, Columbia Center Mall, iPlay, Olive Garden, At Home, Wingstop, Ranch & Home.

# PRICE \$660,000 | \$12.98/SF 1.17 Acres 50,865 SF ADDRESS

8516 W Gage Blvd, Richland, WA 99352

#### CONTACT

Kirt Shaffer Office 509.545.3355 Mobile 509.521.9183 <u>kirt@tippettcompany.com</u> 2815 St, Andrews Loop, Suite F Pasco, WA 99301



### ZONING

CG – Commercial General

#### UTILITIES

Power, Water & Septic available (See Utilities Map below)

#### TAX PARCEL

130993BP5184002 (See Site Plan below)

#### LINKS

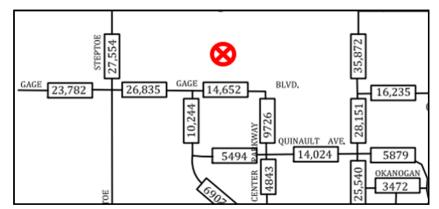
Municipal https://www.go2kennewick.com/ https://www.co.benton.wa.us/

Economic Development https://portofbenton.com/ https://www.tridec.org/

#### **DEMOGRAPHICS**

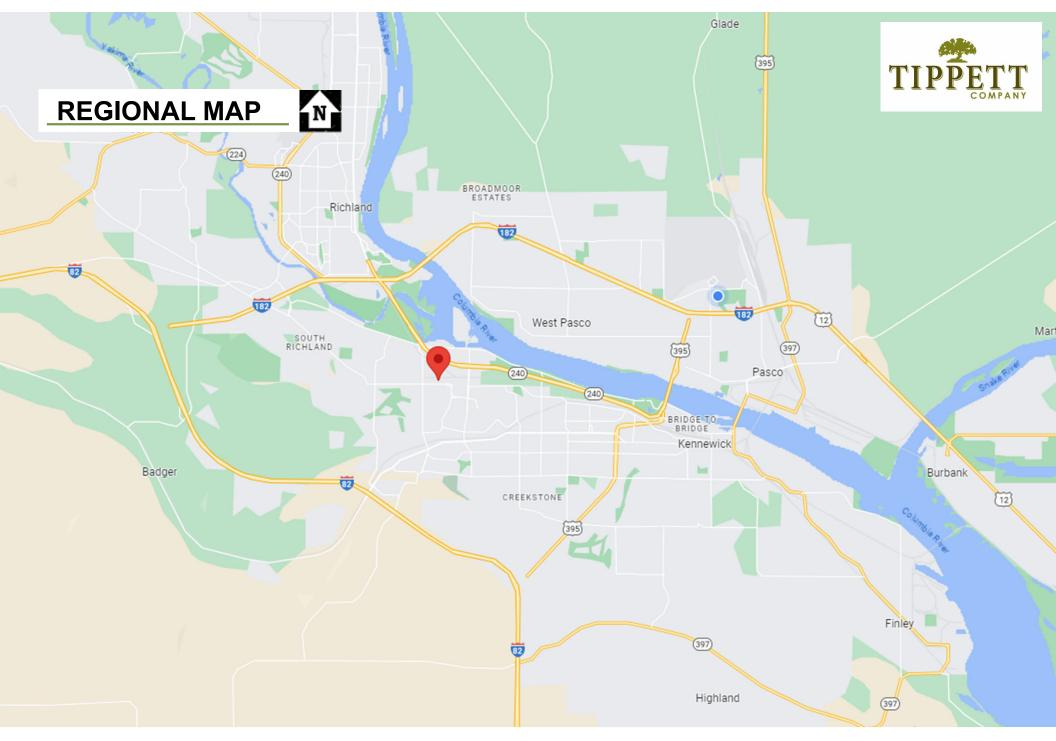
Workforce	City	County
Population	85,540	210,209
Population Density	3,096.5	123.6
Percent Male	50.0%	50.0%
Percent Female	50.0%	50.0%
Median Age	36.8	38.8
People per Household	2.7	2.7
Median Household Income	\$62,983	\$72,708
Average Income per Capita	\$28,991	\$34,222

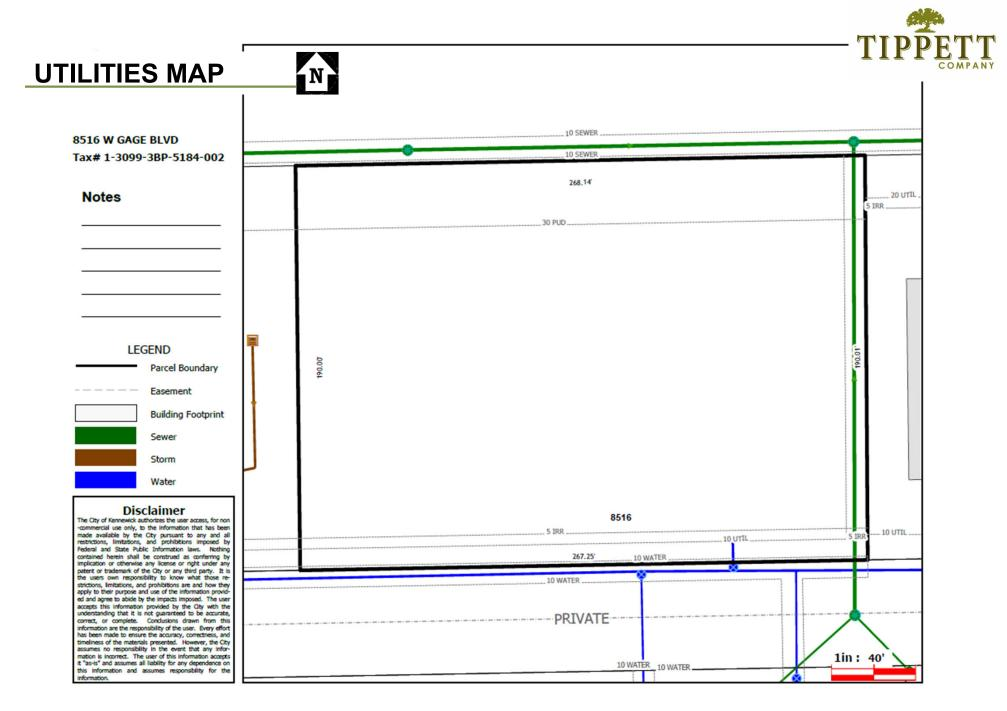
#### **TRAFFIC COUNTS**





No warranty or representation, expressed or implied, is made as to the accuracy of information contained herein, and same is submitted subject to errors, omission, change of price, rental or other conditions and withdrawal without notice. Purchaser and his/her agent are responsible for independently verifying all presented information.







#### SITE PLAN

8516 W GAGE BLVD Tax# 1-3099-3BP-5184-002

LEGEND Parcel Boundary Easement

#### Disclaimer

The City of Kennewick authorizes the user access, for nor ercial use only, to the information that has been made available by the City pursuant to any and all restrictions, limitations, and prohibitions imposed by Federal and State Public Information law contained herein shall be construed as confe implication or otherwise any license or right under an patent or trademark of the City or any third party. the users own responsibility to know what those strictions. Imitations, and prohibitions are and how the apply to their purpose and use of the inf ed and agree to abide by the impacts imposed. The use accepts this information provided by the City with th tanding that it is not guarant correct, or complete. Conclusions drawn from information are the responsibility of the user. Every effort has been made to ensure the accuracy, correctness, an timeliness of the materials presented. However, the Oty assumes no responsibility in the event that any information is incorrect. The user of this information accepts it "as-is" and assumes all liability for any dependence on this information and assumes responsibility for th

